State Heritage Inventory

Item Name: Ilfracombe

Location: 78 Bonds Road, Peakhurst [Hurstville]

Address: Suburb / Nearest Town: Local Govt Area: State: Other/Former Names: Area/Group/Complex: Aboriginal Area: Curtilage/Boundary:	Hurstville	Historic region Parish	: Sydney South : Sydney : St George : Cumberland Group ID:
Item Type:	Built	Group: Residential buildings (C	ategory: House
Owner:	Private - Individual		
Admin Codes:		Code 2:	Code 3:
Current Use:			
Former Uses:			
Assessed Significance:	Local	Endorsed Sig	ificance:
	streetscape. It features cl asymmetrical facade, bul	e is a Federation style weatherboa naracteristic elements of the Feder nosed verandah and timber brack f Federation cottages of the early	ation style including the ets. The house is a good
Historical Notes or Provenance:	since. In 1927, Oliver Arn 'Ilfracombe'. He was an a December 1941, he retire	It 1921 for John Olds, and has been old Olds took up residence and the Iderman on Hurstville Council for r and in 1959 after serving as Deputy uty Mayor again in 1956. Olds Parl	e house became known as nany years. First elected on 6th Mayor in 1944, Mayor in 1946,
	Land Titles Office: DP 56	2915 Lot 4.	
Themes:	National Theme 4. Settlement	State ThemeLocAccommodation (Housing)(no	al Theme
Designer: Maker / Builder: Year Started:	4. Settlement Year Cor		
		leritage Inventory	
Date: 13/02/2013		eport with Images	Page 1

SHI Number Hurstville Heritage Inventory 1810045 **Study Number** State Heritage Inventory Item Name: Ilfracombe Location: 78 Bonds Road, Peakhurst [Hurstville] Physical Description: Two storey weatherboard cottage with a corrugated iron roof typical of the area but distinguished by size and design. It is built to a symmetrical design featuring bay windows with coloured glazing. **Physical Condition: Modification Dates:** Recommended The building should be retained and conserved. A Heritage Assessment and Heritage Impact Management: Statement should be prepared for the building prior to any major works being undertaken. Archival and photographic recording, in accordance with Heritage Council guidelines, should be undertaken before major changes. Management: **Recommended Management** No Action, follow existing management contols **Further Comments:** Criteria a) 78 Bonds Road, Hurstville is a Federation style weatherboarded cottage contributory to the streetscape. Criteria b) Research to date does not indicate any historical association with a person or groups that are important to the historical development of the area. Criteria c) It features characteristic elements of the Federation style including the asymmetrical facade, bull nosed verandah and timber brackets. Criteria d) Social significance of the place requires a more detailed study to ascertain its value for the local community. However, it could be anticipated that the house's Federation style would provide a historical connection to the local community. Criteria e) The house has potential to provide evidence on the construction system of Victorian houses in the area. Criteria f) Criteria g) The house is a good representative example of Federation cottages of the early subdivision. Integrity / Intactness: Moderately intact **References:** Studies: Author Title Number Year 2012 City Plan Heritage Hurstville Community Based Heritage Study Review Parcels: Longitude: Latitude: Location validity: **Spatial Accuracy:** Map Name: Map Scale: **State Heritage Inventory** Date: 13/02/2013 Full Report with Images Page 2

SHI Number Hurstville Heritage Inventory 1810045 Study Number **State Heritage Inventory** Item Name: Ilfracombe Location: 78 Bonds Road, Peakhurst [Hurstville] Northing: AMG Zone: Easting: Listings: Name: Title: Number: Date: Local Environmental Plan Schedule 2 27/05/1994 **Custom Field One: Custom Field Two: Custom Field Three: Custom Field Four: Custom Field Five: Custom Field Six:** Date Updated: 18/01/2013 Status: Basic Data Entry: Date First Entered: 09/10/2001

State Heritage Inventory

Full Report with Images

SHI Number Hurstville Heritage Inventory 1810045 Study Number **State Heritage Inventory** Item Name: Ilfracombe Location: 78 Bonds Road, Peakhurst [Hurstville]

Image/s:



Caption: Street view of Ilfracombe, 78 Bonds Road, Peakhurst. Copyright: Hurstville City Council Image by: City Plan Heritage Image Date: 16/03/2012 Image Number: Image Path: Image File: tn_78-80 Bonds Rd, Peakhurst_1.JPG Thumb Nail Path: **Thumb Nail File:**

State Heritage Inventory

Full Report with Images

State Heritage Inventory

SHI Number 1810045 Study Number

Item Name: Ilfracombe

Location: 78 Bonds Road, Peakhurst [Hurstville]

Image/s:



Caption:Front view of Ifracombe, 78 Bonds Road, Peakhurst.Copyright:Hurstville City CouncilImage by:City Plan HeritageImage Date:16/03/2012Image Number:Image Path:Image File:tn_78-80 Bonds Rd, Peakhurst_2.JPGThumb Nail Path:Image File:Thumb Nail File:Image File:

Date: 13/02/2013

State Heritage Inventory Full Report with Images

Page 5

SHI Number 1810045 Study Number

State Heritage Inventory

Item Name: Ilfracombe

Location: 78 Bonds Road, Peakhurst [Hurstville]

Image/s:



Caption: Side view of Ilfracombe, 78 Bonds Road, Peakhurst. Copyright: Hurstville City Council Image by: City Plan Heritage Image Date: 16/03/2012 Image Number: Image Path: Image File: tn_78-80 Bonds Rd, Peakhurst_3.JPG Thumb Nail Path: Thumb Nail File:

Date: 13/02/2013

State Heritage Inventory Full Report with Images

Page 6

SHI Number 1810045 Study Number

State Heritage Inventory

Item Name: Ilfracombe

Location: 78 Bonds Road, Peakhurst [Hurstville]

Image/s:



State Heritage Inventory Full Report with Images

State Heritage Inventory

SHI Number 1810082 Study Number

Item Name: Rose Lea

Location: 589 Forest Road, Peakhurst [Hurstville]

Address:	589 Forest Road	DUAP Regi	on:	Sydney South
Suburb / Nearest Town:	Peakhurst 2210	Historic reg	on:	Sydney
Local Govt Area:	Hurstville	Par	sh:	St George
State:	NSW	Cou	nty:	Cumberland
Other/Former Names:				
Area/Group/Complex:				Group ID:
Aboriginal Area:				
Curtilage/Boundary:				
Item Type:	Built	Group: Residential buildings (Cat	egory: House
Owner:	Private - Individual			
Admin Codes:		Code 2:		Code 3:
Current Use:	Residential housing			
Former Uses:	Residential housing			
Assessed Significance:		Endorsed S	gnif	icance:
Statement of Significance:	elements of the Inter-War has high aesthetic value of	to the streetscape of Forest Ro bungalows with reference to Fe due to its asymmetrical facade v awning and bricked wall verand	edera /ith a	ation architectural elements. It a street-facing gable, coloured
Historical Notes or Provenance:	Perpetual Trustee Compa In 1924 Robery Hector Ma later known as Rose Lea. Widow, of Peakhurst in 19 Allan James Lockyer and	us Jones, Ashfield purchased a iny after his death in 1914. It wa acDonald bought one lot and de It was sold to Harold Garfield B 972. It was then sold to Jean Ele Christopher John Wilson in 198 3560-192; 3823-84; 7293-109	s su velo ell ir eano	bdivided and sold individually. ped the property with a house 1926 and then to Nellie Bell
Themes:	National Theme			Theme
	4. Settlement	Accommodation (Housing) (none)

Designer:

Maker / Builder:

Date: 13/02/2013

State Heritage Inventory

Full Report with Images

Page 1

State Heritage Inventory

Item Name:	Rose Lea				
Location:	589 Forest Road,	Peakhurst	[Hurstville]		
Year Started:	Year Comp	leted:	Circa:		
Physical Description:	Asymmetrical Inter-war bung windows with small panes, a a brick verandah base with addition made at the rear of	and smaller geome plain timber suppo	etric pattern lead glazed wir	ndows. Also	features
Physical Condition:	Good condition, low archaed	ological potential			
Modification Dates:					
Recommended Management:	The building should be retai Statement should be prepar Archival and photographic n be undertaken before major	ed for the building ecording, in accord	prior to any major works b	eing undert	aken.
Management:	Recommended Management	No Action, follow e	existing management contols		
Further Comments:					
Criteria a)	1924 Inter-War bungalow.				
Criteria b)	Research to date does not in are important to the historica	•		on or group	s that
Criteria c)	This house is contributory to the streetscape of Forest Road. It features characteristic elements of the Inter-War bungalows with reference to Federation architectural elements. It has high aesthetic value due to its asymmetrical facade with a street-facing gable, coloured timber details, a shingled awning and bricked wall verandah. Decorative glass windows embellish the facade.				
Criteria d)	Social significance of the place requires a more detailed study to ascertain its value for the local community. However, it could be anticipated that the house's Inter-War style would provide a historical connection to the local community.				
Criteria e)					
Criteria f)					
Criteria g)	Representative of Inter-War	bungalows			
Integrity / Intactness:					
References:					
Studies:	Author City Plan Heritage	Title Hurstville Com Review	munity Based Heritage Study	Number	Year 2012
Parcels:					
Latitude:			Longitude:		
	State Her	itage Inventory			
ate: 13/02/2013	Full Rep	ort with Images			Page 2

Hui	r Stville Heritag State Heritage Inven		ry		SHI Number 1810082 Study Number
Item Name:	Rose Lea				
Location:	589 Forest Road, Pe	eakhurst [H	urstville]		
Location validity:			Spatial Accu	racy:	
Map Name:			Map S	cale:	
AMG Zone:		Easting:		Northing:	
Listings:	Name: Local Environmental Plan	Title: Schee		Number:	Date: 27/05/1994
Custom Field One:					
Custom Field Two:					
Custom Field Three:					
Custom Field Four:					
Custom Field Five:					
Custom Field Six:					
Data Entry:	Date First Entered: 09/10/2001	Date Updated	: 10/09/2012	Status:	Basic

State Heritage Inventory

Full Report with Images

SHI Number 1810082 Study Number

State Heritage Inventory

Item Name: Rose Lea

Location: 589 Forest Road, Peakhurst [Hurstville]

Image/s:



Caption: Front view of Rose Lea, 589 Forest Road, Hurstville Copyright: Hurstville City Council Image by: City Plan Heritage Image Date: 16/03/2012 Image Number: Image Path: Image File: tn_589 Forest Rd, Penshurst_2.JPG Thumb Nail Path: Thumb Nail File:

State Heritage Inventory Full Report with Images

Page 4

State Heritage Inventory

Item Name: Wesleyan Chapel

Location: 800 Forest Road, Peakhurst [Hurstville]

Address:	800 Forest Road		DUAP Region:	Sydney South
Suburb / Nearest Town:	Peakhurst 2210		Historic region:	Sydney
Local Govt Area:	Hurstville		Parish:	St George
State:	NSW		County:	Cumberland
Other/Former Names:	St Abraam and St Mikha	il Al-Behairy Coptic	Orthodox Church	
Area/Group/Complex:				Group ID:
Aboriginal Area:				
Curtilage/Boundary:				
Item Type:	Built	Group: Religion	Cat	egory: Chapel
Owner:	Religious Organisation			
Admin Codes:		Code 2:		Code 3:
Current Use:				
Former Uses:				
Assessed Significance:	Local		Endorsed Signif	icance:
Statement of Significance:	in Hurstville and it is con	tributive to the Fores ocal community, and	st Road streetsca	Victorian Rustic Gothic Church pe. The Church has been a historical development as part
Historical Notes or Provenance:	The First Methodist Church in Peakhurst was a weatherboard building built in 1856 on land given by John Robert Peake in Forest Road, About opposite Jacques Avenue. Later it was decided to build a new church closer to the centre of population, and an acre of land, next to the school was donated to the church by Mr Innes Scott.			
	£378.2s.9d. it was 30 fee and the stone bearing th and it is thought it was o	et by 18 feet in size v e date '1856' was af riginally the doorstep gle roof, the work be	with walls one foo fixed to it. This sto o from John Robe	e church was built at a cost of t thick. A porch was included one came from the first church, irt Peake's home. The roof was o John Robert Peake who did
		ed with corrugated in	on, and the vestry	e charge of Mr Reg Nicolson. was erected with the idea of it
				ne congregation should move to sed to build a memorial wall at
	State	Heritage Inventor	у	
Date: 13/02/2013	Full	Report with Images		Page 1

State Heritage Inventory

Item Name: Wesleyan Chapel

Location: 800 Forest Road, Peakhurst [Hurstville]

The building was sold in 1976 to the Association for Children with Learning Disabilities. The last service in the church was held on 31st October, 1976.

It is now used by the St Abraam and St Mikhail Al-Behairy Coptic Orthodox Church.

The National Trust of Australia (NSW) classified the building in 1986.

Themes:	National Theme	State Theme	Local Theme
	8. Culture	Religion	(none)

Designer:

Maker / Builder:

Date

Year Started:	Year Completed	: 1879	Circa:	No	
Physical Description:	Stone building, 30 feet by 18 feet with corrugated iron. Gable accer rear and side of building				
Physical Condition:	well maintained and in good conc	dition			
Modification Dates:					
Recommended Management:	The building should be retained a Statement should be prepared fo Archival and photographic record be undertaken before major chan	r the building prior to ling, in accordance v	o any majo	or works being undert	aken.
Management:	Recommended Management No	o Action, follow existing n	nanagement	contols	
Further Comments:					
Criteria a)	The Wesleyan Chapel has been a was rebuilt in 1879 in the Victoria early development and establish	n Rustic Gothic style	e. It provid	les tangible evidence	
Criteria b)					
Criteria c)	The church is a good example of to the streetscape.	a Victorian Rustic G	othic eccl	esiastical building cor	ıtributive
Criteria d)	The Chapel has been a focus for historical development as part of			y, and is integral to its	;
Critoria a)	The Chanal has notential to provi State Heritage		oonetrijotij	on system of Vistorian	,
te: 13/02/2013	Full Report w	-			Page 2

State Heritage Inventory

Item Name:	Wesleyan Chape)		
Location:	800 Forest Road, P	eakhurst [Hurstville]	
Griteria ej	churches in the area.			
Criteria f)				
Criteria g)	Representative of Victorian Ru	ustic Gothic churches		
Integrity / Intactness:	Externally intact			
References:	Author	Title		Year
	Hatton, D.J.	Peakhurst in Early Days		1981
Studies:	Author	Title	Number	Year
	City Plan Heritage	Hurstville Community Based Herita Review	ige Study	2012
Parcels:				
Latitude:		Long	itude:	
Location validity:		Spatial Acc	uracy:	
Map Name:		Мар	Scale:	
AMG Zone:		Easting:	Northing:	
Listings:	Name:	Title:	Number:	Date:
	Local Environmental Plan	Schedule 2		27/05/1994
Custom Field One:				
Custom Field Two:				
Custom Field Three:				
Custom Field Four:				
Custom Field Five:				
Custom Field Six:				
Data Entry:	Date First Entered: 09/10/2001	Date Updated: 09/09/2012	Status:	Basic

Date: 13/02/2013

State Heritage Inventory

Full Report with Images

Page 3

State Heritage Inventory

SHI Number 1810083 Study Number

Item Name: Wesleyan Chapel

Location: 800 Forest Road, Peakhurst [Hurstville]

Date: 13/02/2013

State Heritage Inventory

Full Report with Images

Page 4

State Heritage Inventory

SHI Number 1810083 Study Number

Item Name: Wesleyan Chapel

Location: 800 Forest Road, Peakhurst [Hurstville]

Image/s:



Caption: Street view of the Wesleyan Chapel, 800 Forest Road, Peakhurst Copyright: Hurstville City Council Image by: City Plan Heritage Image Date: 16/03/2012 Image Number: Image Path: Image File: tn_800 Forest Rd, Peakhurst_1.JPG Thumb Nail Path: Thumb Nail File:

State Heritage Inventory Full Report with Images

State Heritage Inventory

SHI Number 1810083 Study Number

Item Name: Wesleyan Chapel

Location: 800 Forest Road, Peakhurst [Hurstville]

Image/s:



Caption: Side view and signage of Wesleyan Chapel, 800 Forest Road, Peakhurst Copyright: Hurstville City Council Image by: City Plan Heritage Image Date: 16/03/2012 Image Number: Image Path: Image File: tn_800 Forest Rd, Peakhurst_2.JPG Thumb Nail Path: Thumb Nail File:

Date: 13/02/2013

State Heritage Inventory Full Report with Images

Page 6

State Heritage Inventory

SHI Number 1810083 Study Number

Item Name: Wesleyan Chapel

Location: 800 Forest Road, Peakhurst [Hurstville]

Image/s:



Caption:Side view of Wesleyan Chapel, 800 Forest Road, PeakhurstCopyright:Hurstville City CouncilImage by:City Plan HeritageImage Date:16/03/2012Image Rumber:Image Path:Image File:tn_800 Forest Rd, Peakhurst_4.JPGThumb Nail Path:Image Sile:

Date: 13/02/2013

State Heritage Inventory Full Report with Images

Page 7

State Heritage Inventory

SHI Number 1810083 Study Number

Item Name: Wesleyan Chapel

Location: 800 Forest Road, Peakhurst [Hurstville]

Image/s:



Caption: Later side addition at Wesleyan Chapel, 800 Forest Road, Peakhurst Copyright: Hurstville City Council Image by: City Plan Heritage Image Date: 16/03/2012 Image Number: Image Path: Image File: tn_800 Forest Rd, Peakhurst_5.JPG Thumb Nail Path: Thumb Nail File:

State Heritage Inventory Full Report with Images

State Heritage Inventory

SHI Number 1810083 Study Number

Item Name: Wesleyan Chapel

Location: 800 Forest Road, Peakhurst [Hurstville]

Image/s:



Caption:	Forest Road undergoing roadworks, 1981. Wesleyan Chapel, 800 Forest Road, Peakhurst shown at far right
Copyright:	Hurstville City Council
Image by:	Hurstville City Library Historical Photograph Collection
Image Date:	
Image Number:	
Image Path:	
Image File:	800 Forest Rd 1981 C1602574108).jpg
Thumb Nail Path:	
Thumb Nail File:	

State Heritage Inventory Full Report with Images


State Heritage Inventory

SHI Number 1810083 Study Number

Item Name: Wesleyan Chapel

Location: 800 Forest Road, Peakhurst [Hurstville]

Image/s:



Caption: Wesleyan Chapel, 800 Forest Road, Peakhurst, 1910 Copyright: Hurstville City Council Image by: Hurstville City Library Historical Photograph Collection Image Date: Image Number: Image Path: Image File: wesleyan church, Peakhurst 1910 C1602583351.jpg Thumb Nail Path: Thumb Nail File:

Date: 13/02/2013

State Heritage Inventory Full Report with Images

Page 10


State Heritage Inventory

SHI Number 1810083 Study Number

Item Name: Wesleyan Chapel

Location: 800 Forest Road, Peakhurst [Hurstville]

Image/s:



Caption: Front detail of Wesleyan Chapel and fence, 800 Forest Road, Peakhurst, 1910 Copyright: Hurstville City Council Image by: Hurstville City Library Historical Photograph Collection Image Date: Image Number: Image Path: Image File: wesleyan church 1910 C1603251923.jpg Thumb Nail Path: Thumb Nail File:

State Heritage Inventory Full Report with Images


State Heritage Inventory

SHI Number 1810083 Study Number

Item Name: Wesleyan Chapel

Location: 800 Forest Road, Peakhurst [Hurstville]

Image/s:



Caption: Copyright: Image by: Image Date: Image Number: Image Path: Image File: Thumb Nail Path: Thumb Nail File:

Date: 13/02/2013

State Heritage Inventory

Full Report with Images

Page 12


State Heritage Inventory

SHI Number 1810083 Study Number

Item Name: Wesleyan Chapel

Location: 800 Forest Road, Peakhurst [Hurstville]

Image/s:



Caption: Copyright: Image by: Image Date: Image Number: Image Path: Image File: Thumb Nail Path: Thumb Nail File:

Date: 13/02/2013

State Heritage Inventory

Full Report with Images

Page 13